

2017/SOM3/EPWG/025 Agenda Item: 13.5

Philippines Update on Recent Disasters

Purpose: Information Submitted by: Philippines



12th Emergency Preparedness Working Group Meeting Ho Chi Minh City, Viet Nam 21-22 August 2017



PHILIPPINE UPDATES ON RECENT DISASTERS

12th Emergency Preparedness Working Group Meeting 21 – 22 August 2017 Ho Chi Minh City, Viet Nam

EDWIN M. SALONGA

Chief, Disaster Risk Governance Division Policy Development and Planning Service Office of Civil Defense National Disaster Risk Reduction and Management Council

SCOPE OF PRESENTATION

- I. Philippine Context
- II. Updates on Recent Disasters
- III. Philippine DRR Plans/Policies
- IV. Ways Forward



DHUIPPINE CONTEXT

PHILIPPINE CONTEXT















UPDATES ON RECENT DISASTERS

SURIGAO EARTHQUAKE

10 February 2017

TOTAL DAMAGE COST: ₱719,558,532.91



MAGNITUDE: 6.7 AFTERSHOCKS RECORDED: 297 AFFECTED POPULATION: 53,455 PERSONS

Epicentral map of 10 February 2017 M6.7 Surigao del Norte Earthquake

DEAD: 8

INJURED: 249

BATANGAS EARTHQUAKE SWARM 04 April 2017

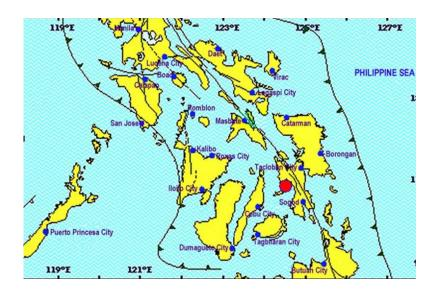
AFFECTED POPULATION: 29,925 PERSONS

INJURED: 6



Magnitude	Origin	Date/Time	Location	Depth
Ms 5.5	Tectonic	04 Apr 2017 - 08:58:45 PM	Tingloy (Batangas)	7 km
Ms 4.4	Tectonic	04 Apr 2017 - 10:44:21 PM	Tingloy (Batangas)	1 km
Ms 4.9	Tectonic	04 Apr 2017 - 11:13:47 PM	Tingloy (Batangas)	8 km
Ms 4.9	Tectonic	05 Apr 2017 - 12:49:01 AM	Tingloy (Batangas)	6 km
Ms 4.7	Tectonic	05 Apr 2017 - 10:32:41 PM	San Luis (Batangas)	9 km
Ms 4.1	Tectonic	08 Apr 2017 - 08:29:15 AM	Mabini (Batangas)	31 km
Ms 5.6	Tectonic	08 Apr 2017 - 03:07:55 PM	Mabini (Batangas)	27 km
Ms 6.0	Tectonic	08 Apr 2017 - 03:09:21 PM	Mabini (Batangas)	8 km
Ms 4.1	Tectonic	08 Apr 2017 - 03:29:09 PM	San Luis (Batangas)	26 km
MLv 4.7	Tectonic	08 Apr 2017 - 04:36:00 PM	Calatagan (Batangas)	42 km
Ms 4.3	Tectonic	08 Apr 2017 - 11:22:53 PM	Mabini (Batangas)	1 km
Ms 4.1	Tectonic	08 Apr 2017 - 11:57:20 PM	Mabini (Batangas)	1 km
Ms 4.5	Tectonic	16 Apr 2017 - 03:37:23 AM	Mabini (Batangas)	17 km

ORMOC EARTHQUAKE 06 July 2017



DEAD: 3

MAGNITUDE: 6.5 AFTERSHOCKS RECORDED: 1,099 AFFECTED POPULATION: 16,052 PERSONS

INJURED: 493 TOTAL DAMAGE COST: ₱220,210,127.00

MINDANAO FLOODING 10 July 2017



Cotabato City under state of calamity due to floods

Floods displace thousands in Mindanao

DEAD: 1 INJURED: 6 TOTAL DAMAGE COST: ₱22,165,888.25


MARAWI CRISIS








PHILIPPINE DRR POLICIES




National Disaster
Risk Reduction
Management
Plan

✓ National Disaster Response Plan



 National Disaster Response Plan for Consequence Management and Terrorism-related incidents



- ✓ National Disaster Response Plan for Hydromet
- ✓ National Disaster Response Plan for Earthquake
- ✓ Contingency Plan for the "7.2 Magnitude Earthquake



WAYS FORWARD

WAYS FORWARD

- ✓ Enhancement of Laws and Policies in DRR
- Construction of Permanent Evacuation Centers and Response Depots



THANK YOU!